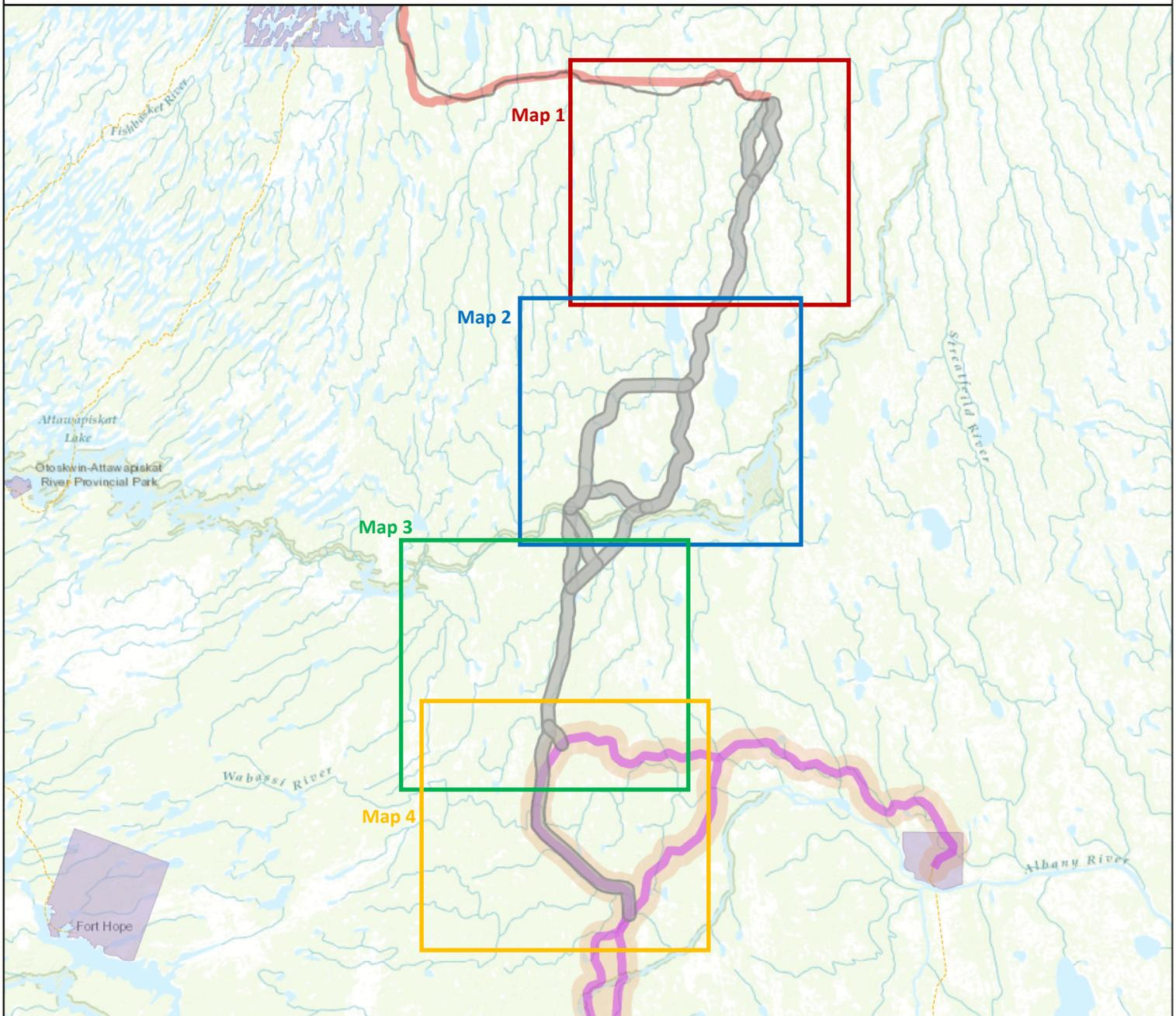




Overview Map: Northern Road Link Project

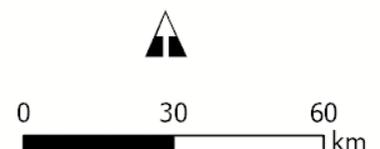


Legend:

- Proposed Webeque Supply Road—Alternative Route
- Proposed Webeque Supply Road—Community Preferred Route
- Proposed Northern Road Link Corridor
- Proposed Marten Falls Route
- Proposed Marten Falls Route—Study Area
- Reserve Lands
- Winter Road

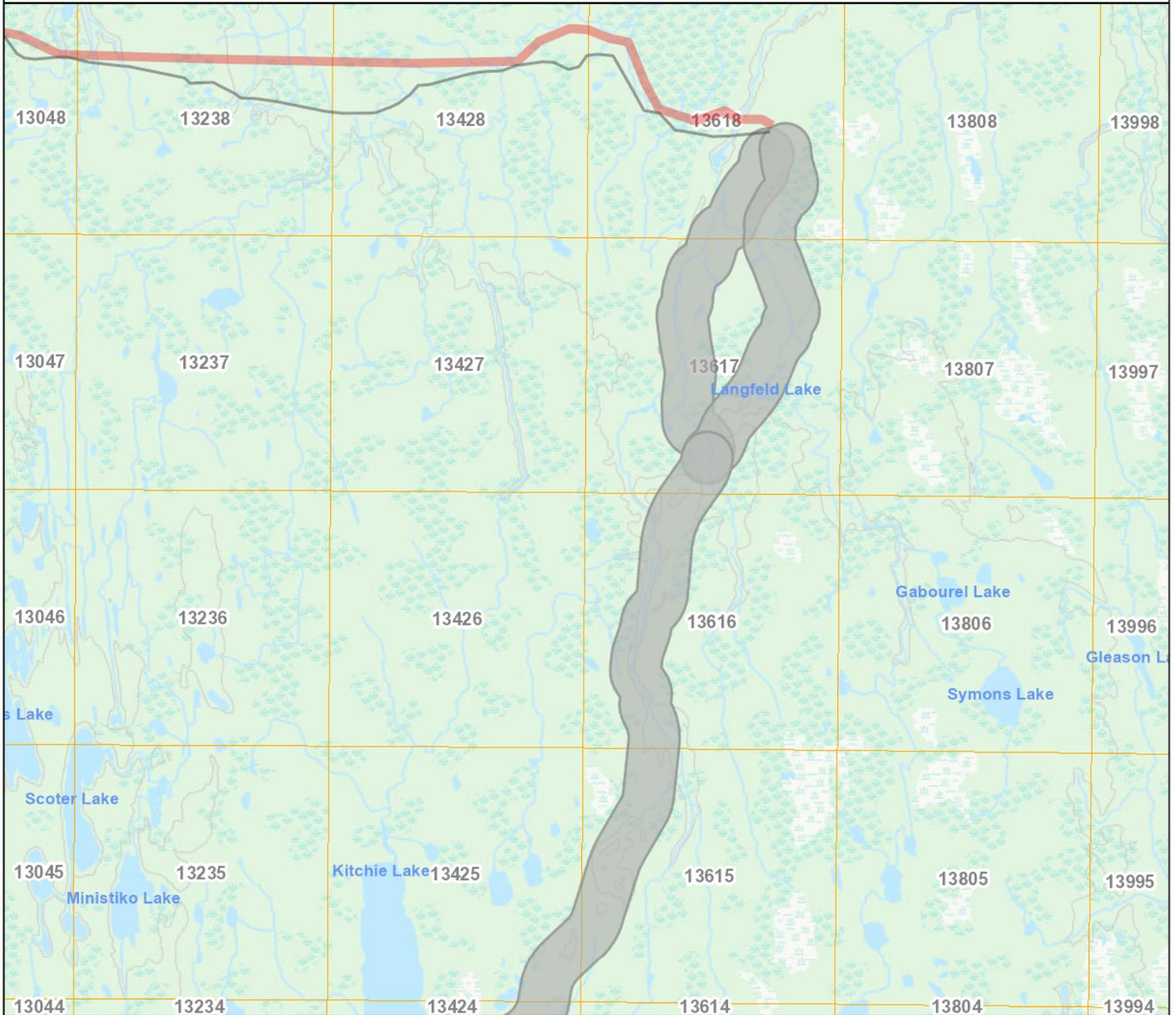
Disclaimer: This map produced for illustrative purposes only and should not be relied on as a precise indicator of routes or locations, nor as a guide to navigation. The Impact Assessment Agency of Canada (IAAC) shall not be liable in any way for the use of, or reliance upon, this map or any information on this map. Absence of a feature in the map does not mean they do not exist in this area.

Map created: 2021-11-10 10:38 AM





Northern Road Link Corridor — Map 1



Legend:


-  Proposed Webequie Supply Road—Alternative Route
-  Proposed Webequie Supply Road—Community Preferred Route
-  Proposed Northern Road Link Corridor
-  UTM—10Km Grid

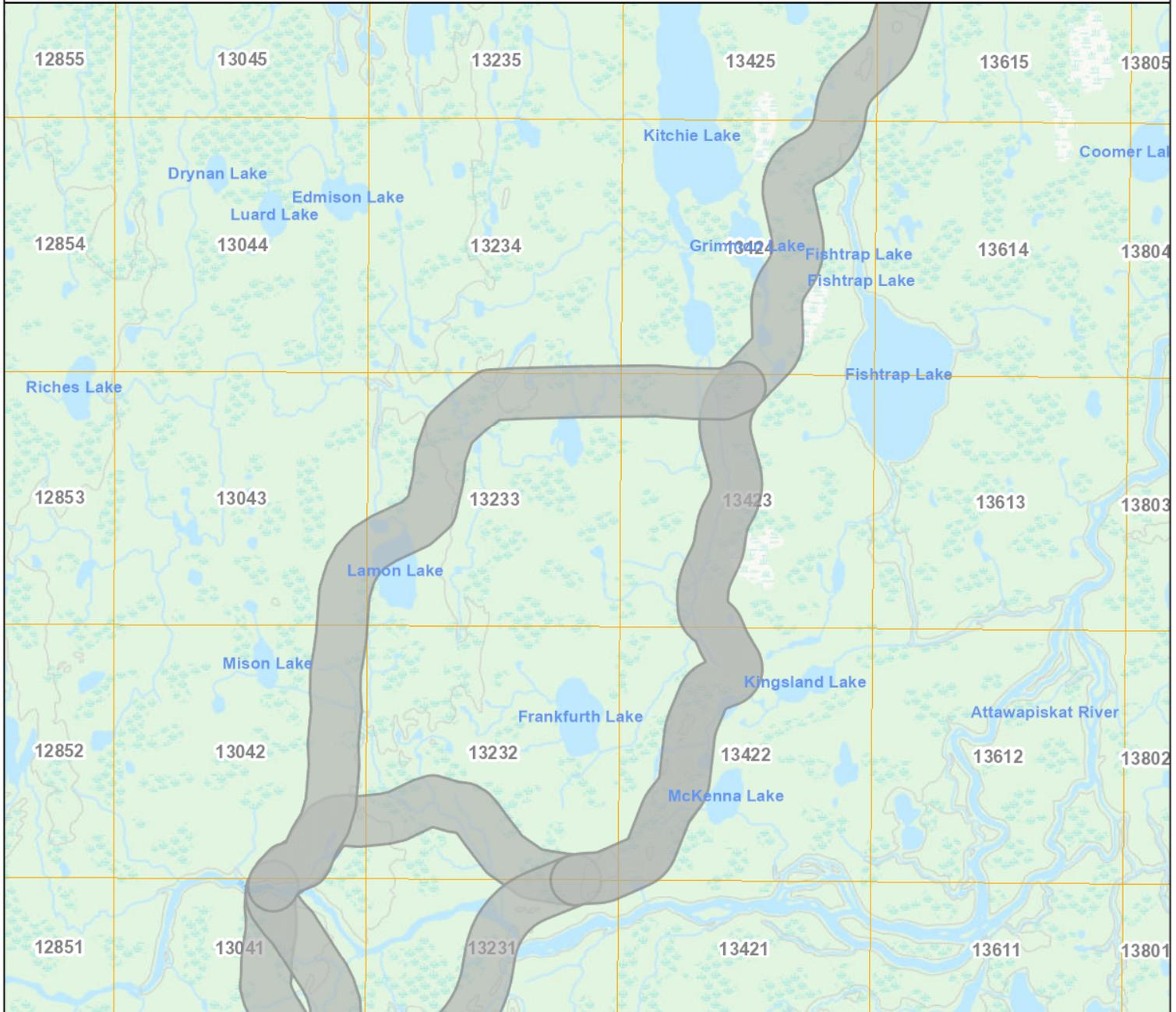
Notes:

Notes:

Disclaimer: This map produced for illustrative purposes only and should not be relied on as a precise indicator of routes or locations, nor as a guide to navigation. The Impact Assessment Agency of Canada (IAAC) shall not be liable in any way for the use of, or reliance upon, this map or any information on this map. Absence of a feature in the map does not mean they do not exist in this area.

Map created: 2021-11-09 3:56 PM





Legend:

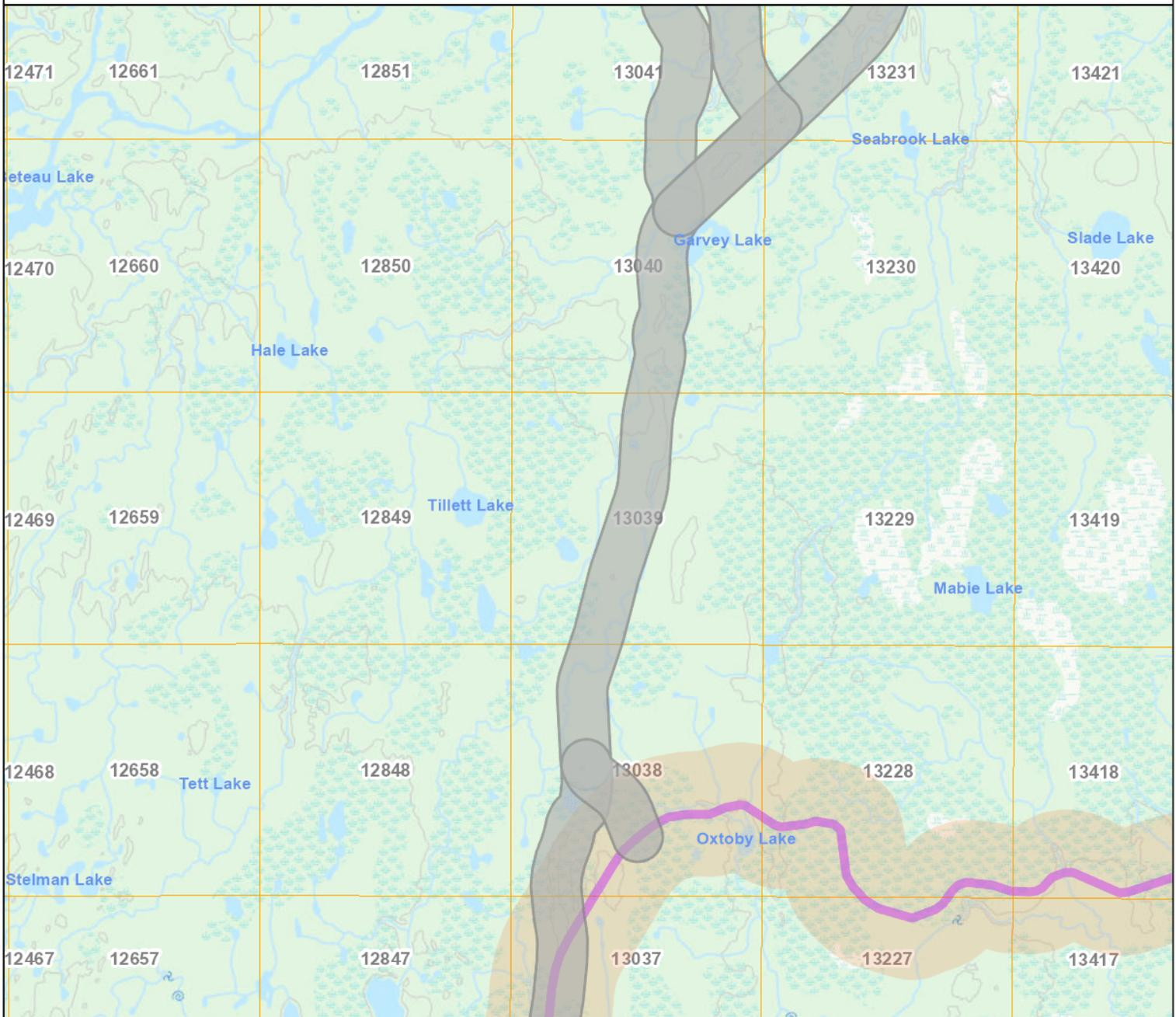
-  Proposed Northern Road Link Corridor
-  UTM—10Km Grid

Notes:

Disclaimer: This map produced for illustrative purposes only and should not be relied on as a precise indicator of routes or locations, nor as a guide to navigation. The Impact Assessment Agency of Canada (IAAC) shall not be liable in any way for the use of, or reliance upon, this map or any information on this map. Absence of a feature in the map does not mean they do not exist in this area.

Map created: 2021-11-09 3:58 PM





Legend:

-  Proposed Northern Road Link Corridor
-  Proposed Marten Falls Route
-  Proposed Marten Falls Route—Study Area
-  UTM—10Km Grid

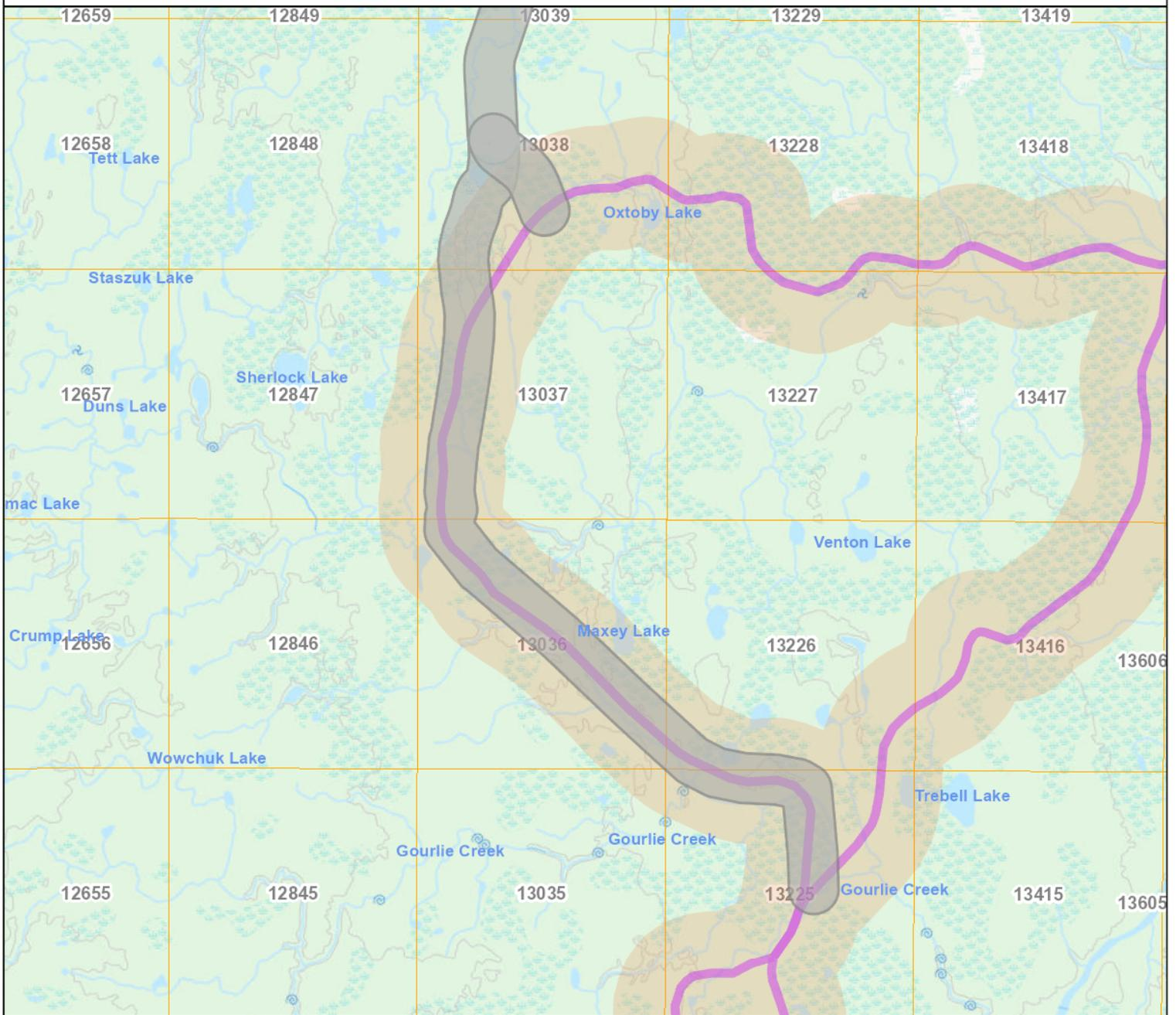
Notes:

Notes:

Disclaimer: This map produced for illustrative purposes only and should not be relied on as a precise indicator of routes or locations, nor as a guide to navigation. The Impact Assessment Agency of Canada (IAAC) shall not be liable in any way for the use of, or reliance upon, this map or any information on this map. Absence of a feature in the map does not mean they do not exist in this area.

Map created: 2021-11-09 4:01 PM





Legend:

-  Proposed Northern Road Link Corridor
-  Proposed Marten Falls Route
-  Proposed Marten Falls Route—Study Area
-  UTM—10Km Grid

Notes:

Disclaimer: This map produced for illustrative purposes only and should not be relied on as a precise indicator of routes or locations, nor as a guide to navigation. The Impact Assessment Agency of Canada (IAAC) shall not be liable in any way for the use of, or reliance upon, this map or any information on this map. Absence of a feature in the map does not mean they do not exist in this area.

Map created: 2021-11-09 4:03 PM

